



Silver Creek 2016 Total Phosphorus Grab Sample Data • SL-172 SL-FLD • SL-COU SL-CKR SL-FCR ----WQ Std 3 2.5 0 TOTAL PHOSPHORUS (MG/L) 0 2 1.5 0 1 0.5 0 1/31/2016 5/10/2016 6/29/2016 8/18/2016 10/7/2016 11/26/2016 1/15/2017 3/21/2016 DATE SAMPLED

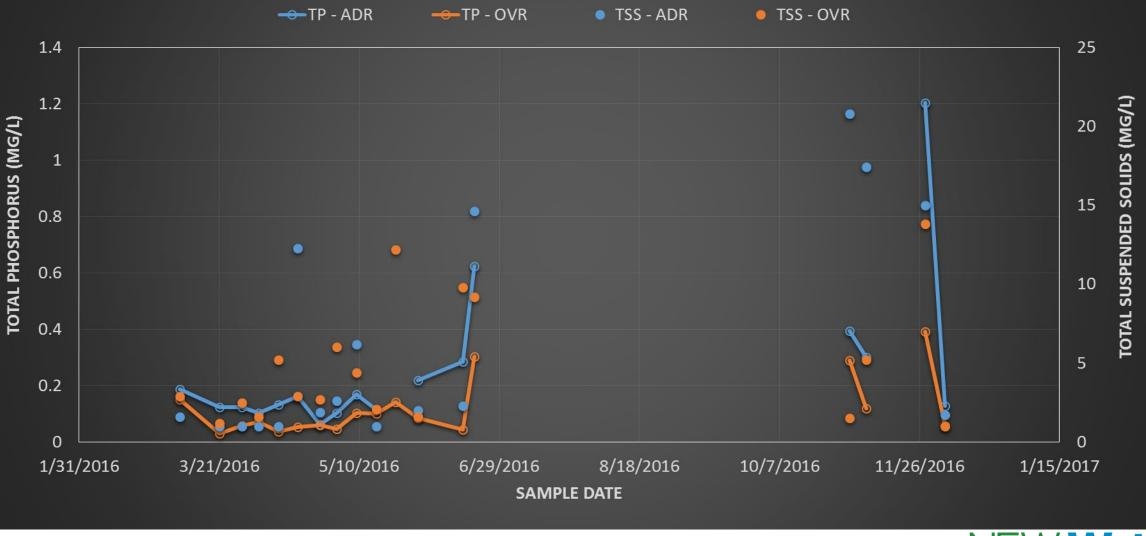


• SL-172 SL-FLD SL-COU ● SL-CKR SL-FCR* -WQ Std 200 180 TOTAL SUSPENDED SOLIDS (MG/L) 160 140 120 100 0 0 80 60 40 0 . 20 18 • 🗧 o o o o o 🔒 🔒 🗧 🗧 🏮 0 1/31/2016 3/21/2016 5/10/2016 6/29/2016 8/18/2016 10/7/2016 11/26/2016 1/15/2017 DATE SAMPLED

Silver Creek 2016 Total Suspended Solids Grab Sample Data

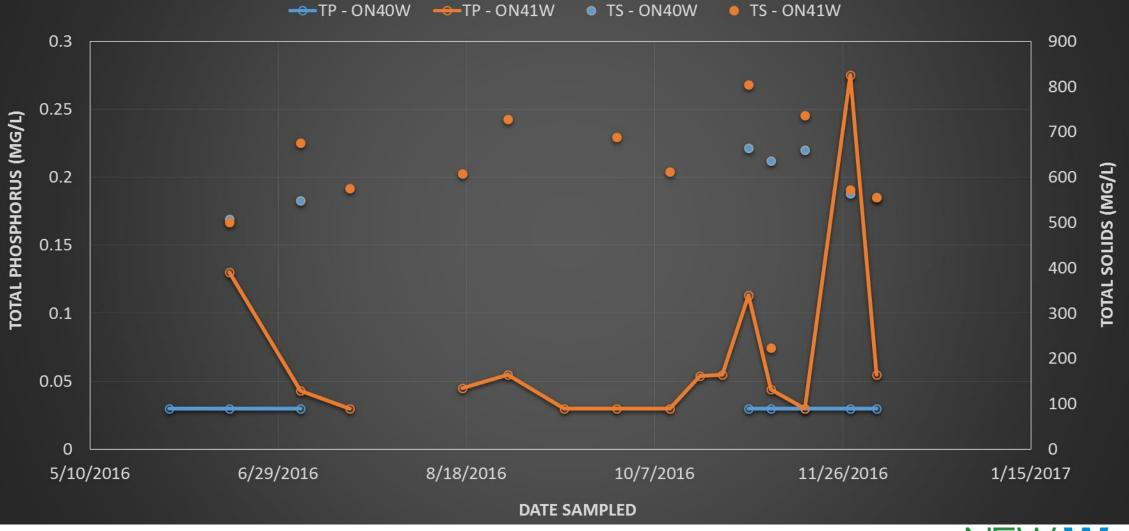


Fund for Lake Michigan Wetland Sites

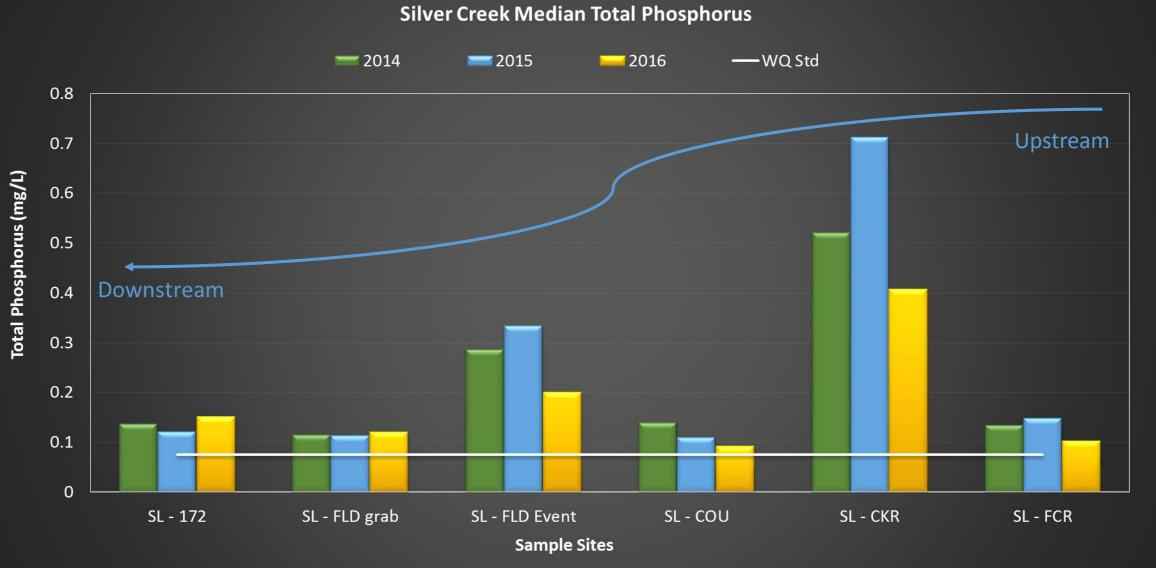




Initial Ground Tile Data

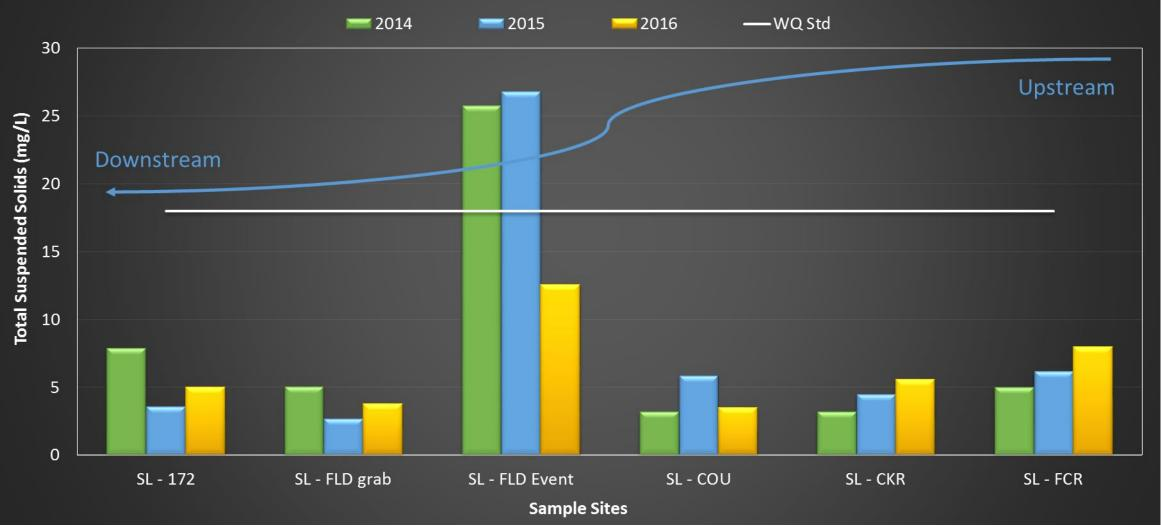








Silver Creek Median Total Suspended Solids





Questions?

