#### Trimble.

MAPS | Maps & Applications for Professional Solutions

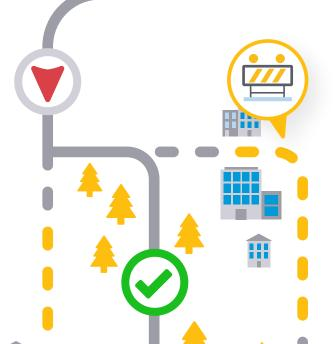
### 5 REASONS WHY TRAFFIC DATA IS IMPORTANT

# Keep drivers safe with early warnings

Any adverse conditions that could cause an accident, such as **weather** or **traffic build-ups**, are **instantly** communicated to the driver ahead of time, allowing them to brake early with plenty of room for stopping.

**DANGER AHEAD** 

Begin slowing down now



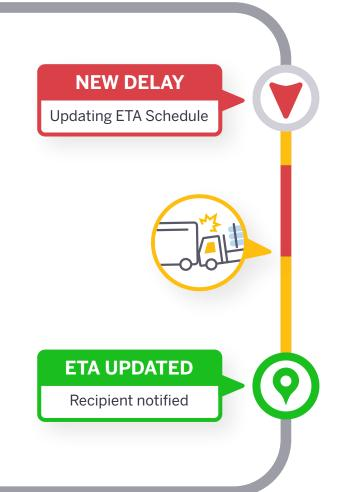
### Provide a detailed view of the route ahead for peace of mind

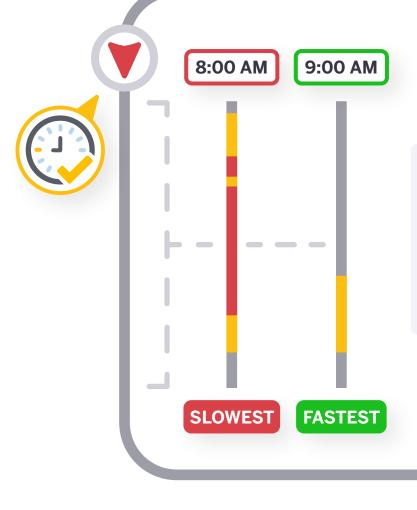
Drivers have complete oversight in their route planning and can make changes depending on their **route preference** - allowing them to

concentrate when they get on the road.

# Accurate ETAs to boost customer satisfaction

Once on-route, ETAs can change depending on unforeseen conditions. Avoid late deliveries and dissatisfied customers by **keeping the whole supply chain up to date** and work to ensure customer SLAs are reached.





### Improved efficiency with realistic drive times

Traffic uses both **live and historical traffic data** to calculate travel time, ensuring drivers don't waste time and money.

**NEW ROUTE** 

#### Automatically provides an alternative route suggestion to stay on plan

Severe delays or road closures that occur enroute don't need to affect the journey. Drivers can quickly **calculate an alternate faster route** that helps them to avoid traffic entirely.



#### **Contact Us Today!**



Global Offices: USA, UK, France, Germany, Sweden, India, Australia

© 2021, Trimble Inc. All rights reserved Trimble, the Globe & Triangle Logo, PC+MILER, CoPilot, Appian, and MileOn are trademarks of Trimble Inc., registered in the United States Patent and Trademark Office and/or in other countries. All other trademarks are the property of their respective owners.

